

20 242

BOARD REPORT	NO	20-243
DATE December 17, 2020	C.D	14
BOARD OF RECREATION AND PARK COMMISSIONERS		
SUBJECT: TRACT MAP NO. VTT-74890 - RECOMMENDATION AGENCY FOR LAND DEDICATION OR IN-LIEU PARK F	7 1070	2 2 202
AP Diaz  H. Fujita  N. Williams		
V. Israel		
Gener	al Manage	
Approved X Disapproved	Withdraw	

## RECOMMENDATIONS

- 1. Recommend that the Advisory Agency require Tract Map No. VTT-74890 (Project) to pay in-lieu fees to the City in order fulfill the Project's requirements under provisions of Los Angeles Municipal Code Section 12.33; and,
- Authorize the Department of Recreation and Parks' (RAP) General Manager or designee to provide a Report to the Advisory Agency informing them of the Board of Recreation and Park Commissioners' (Board) recommendation.

## PARK FEE SUMMARY

Ordinance 184,505 (Parks Dedication and Fee Update Ordinance) became effective on January 11, 2017. Ordinance 184,505 requires most residential projects that create new dwelling units or joint living and work quarters to dedicate land or to pay a fee in-lieu (Park Fee) for the purpose of developing park and recreational facilities. Residential projects that propose one or more additional dwelling units are subject to these requirements unless they meet one of the exceptions listed in Los Angeles Municipal Code (LAMC) Section 12.33 C.3 (e.g. certain affordable housing units and secondary dwelling units may be exempt from any requirement to pay a fee).

LAMC Section 17.03 (Advisory Agency) states that "[t]he Advisory Agency is charged with the duty of making investigations and reports on the design and improvement of proposed subdivisions, of requiring the dedication of land, the payment of fees in lieu thereof, or a combination of both, for the acquisition and development of park and recreation sites and facilities...". The Director of the City Planning Department (City Planning) is designated as the Advisory Agency for the City of Los Angeles and is authorized to act in such capacity through one or more deputies appointed by him or her for that purpose.

PG. 2 NO. 20-243

LAMC Section 17.04 (Subdivision Committee) states that RAP is to submit a Report to the Advisory Agency for each application for subdivision map approval and that report "shall contain recommendations, approved by the Board of Recreation and Park Commissioners, specifying the land to be dedicated, the payment of fees in lieu thereof, or a combination of both for the acquisition and development of park or recreational sites and facilities to serve the future inhabitants of such subdivision... ".

## **PROJECT SUMMARY**

The proposed Project, located at 2117 – 2147 East Violet Street and 2118 – 2142 East 7<sup>th</sup> Place in the Central City community of the City, proposes a new mixed-use development comprised of 347 live-work units, 57 of which are affordable units, along with office, commercial, and community spaces. There are currently six (6) existing live-work units and existing commercial space on the proposed Project site that will remain. The proposed subdivision map is for the merger of 16 lots and re-subdivision into 3 lots for residential and commercial condominium purposes.

The proposed Project also includes approximately 39,719 square-feet (SF) of common open space, which includes a publicly accessible paseo system, ground floor courtyard, indoor and outdoor amenity spaces, and a pool.

The Project, as submitted to City Planning, is not proposing to make a park land dedication to the City of Los Angeles either on-site or off-site of the Project location.

Conceptual renderings of the Project are attached (Attachment 1).

## EARLY CONSULTATION MEETING

Pursuant to LAMC Section 12.33 D.1, applicants of residential Subdivision projects with more than fifty (50) residential dwelling units are required to meet with RAP and City Planning prior to submitting a tract map application to City Planning. Per LAMC Section 12.33 D.1, "[t]he purpose of this early consultation is to discuss whether the City requires land dedication for the project and/or to discuss credits available to the applicant, if any."

RAP and City Planning staff held an Early Consultation meeting with Project representatives on **November 9, 2020.** The meeting included a discussion of the requirements of LAMC Section 12.33, the maximum land dedication that the Project could be required to provide, options and opportunities for on-site or off-site park land dedications, the calculation of Park Fees, and the various recreational credits available to the proposed Project.

## ADVISORY AGENCY

The proposed Project filed a tract map application with City Planning on <u>February 13, 2017</u>. On August 31, 2020, the Advisory Agency sent RAP a notification requesting RAP provide its report and recommendations on the Project by a deadline identified as "<u>40 days from date of filing</u>." The Advisory Agency Filing Notification is attached (Attachment 2).

PG. 3 NO.\_\_20-243

It should be noted that City Planning accepted the tract map application for the Project prior to the required Early Consultation meeting. After RAP staff received the above notification, staff contacted City Planning staff and advised them that the project had not yet participated in the required Early Consultation meeting and that the Project application should be placed on hold until the required Early Consultation Meeting was completed. RAP staff advised City Planning staff that RAP's comments for the proposed Project would be provided after the required Early Consultation meeting was held and the Board had an opportunity to consider the project and provide a report to the Advisory Agency.

If no written Report is provided to the Advisory Agency, the Advisory Agency will assume that RAP has no report to make.

## REQUIRED LAND DEDICATION AND IN-LIEU FEE PAYMENT

Pursuant to LAMC Section 12.33 C, "All new residential dwelling units and joint living and work quarters shall be required to dedicate land, pay a fee, or provide a combination of land dedication and fee payment for the purpose of acquiring, expanding and improving park and recreational facilities for new residents."

LAMC 12.33 D.2.b states "Any land dedication for park and recreation purposes shall not be deducted from a site's gross lot area for the purposes of calculating project density, lot area, buildable area or floor area ratio."

## Land Dedication

LAMC Section 12.33 D states that residential Subdivision projects with more than fifty (50) residential dwelling units can be required by the City to dedicate land to the City for park and recreation purposes. The maximum amount of land that the Advisory Agency could require a project to dedicate to the City is calculated based on the formula detailed in LAMC Section 12.33 D.2:

- LD = (DU x P) x F
  - LD = Land to be dedicated in acres.
  - DU = Total number of new market-rate dwelling units.
  - P = Average number of people per occupied dwelling unit as determined by the most recent version of the U.S. Census for the City of Los Angeles.
    - P = 2.88
  - F = Park Service factor, as indicated by the Department of Recreation and Parks rate and fee schedule.
    - F = 0.00251 (2.51 acres of park land per 1,000 residents)

The **maximum** required land dedication for the Project's proposed 347 units would be:

**2.51 Acres** =  $(347 \times 2.88) \times 0.00251$ 

PG. 4 NO. 20-243

The amount of land that is required to be dedicated is subject to change depending on the Park Service factor in effect at the time the Project is required to dedicate the land; the number of exempt dwelling units (e.g. affordable housing units, existing dwelling units to be replaced on site, etc.) included as part of the Project; any Dwelling Unit Construction Tax previously paid by the Project; and, any credits granted by RAP to the Project for improvements to dedicated park land or for eligible privately owned recreational facilities and amenities.

As currently proposed, the Project has 57 affordable units that would likely qualify for an exemption per LAMC Section 12.33 C.3. If those dwelling units are ultimately determined to be exempt, the maximum required land dedication for the Project would be:

**2.10 Acres** =  $(290 \times 2.88) \times 0.00251$ 

Per LAMC Section 12.33 D.3, land dedications may be made on-site or off-site of the project location. Any off-site land dedication shall be located within a certain radius of the project site, as specified below:

- a) Neighborhood Park: within a 2-mile radius
- b) Community Park: within a 5-mile radius
- c) Regional Park: within a 10-mile radius

While the Advisory Agency has the authority to require the Project to dedicate land to the City for park purposes, the Board would need to approve any proposed park land dedication before that land can be acquired and accepted by the City. Therefore, if the Advisory Agency requires the Project to dedicate land to the City, RAP staff would need to prepare a subsequent report to the Board regarding the proposed land dedication. That report would detail the amount and location of the land being dedicated, and the improvements, if any, proposed to be developed on the dedicated property. Additionally, if it is determined that the Project will provide a combination of land dedication and fee payment, the report would also identify the amount of inlieu fees that would be owed to the City after RAP credits the Project for the amount of land being dedicated.

Per Section 66477 (7) of the California Government Code, "Only the payment of fees may be required in subdivisions containing 50 parcels or less, except that when a condominium project, stock cooperative or community apartment project, as those terms are defined in Sections 4105, 4125, and 4190 of the Civil Code, exceeds 50 dwelling units, dedication of land may be required notwithstanding that the number of parcels may be less than 50."

Per the Project applicant, the Project is classified as a condominium project as defined in Section 4105 of the Civil Code.

PG. 5 NO. 20-243

## In-Lieu Fee Payment

Pursuant to LAMC Section 12.33, the Park Fee amount is determined by the type of residential development project (Subdivision or Non-Subdivision) being developed. RAP shall collect these fees pursuant to LAMC Section 19.17 and the Park Fees Section of RAP's Rate and Fee Schedule. As of July 1, 2020, Residential Subdivision projects that are subject to the Subdivision fee shall pay:

## \$13,609.00 x number of new non-exempt dwelling units

The **maximum** Park Fees payment for the Project's proposed 347 units would be:

 $$4,722,323.00 = $13,609.00 \times 347$  dwelling units

As currently proposed, the Project has 57 dwelling units that would likely qualify for an exemption per LAMC Section 12.33 C.3. If those dwelling units are ultimately determined to be exempt, the <u>maximum</u> required Park Fee payment for the Project would be:

 $$3,946,610.00 = $13,609.00 \times 290$  dwelling units

The amount of Park Fees that are required to be paid is subject to change depending on the Park Fee schedule in effect in the year of payment; the number of exempt dwelling units (e.g. affordable housing units, existing dwelling units to be replaced on site, etc.) included as part of the Project; any Dwelling Unit Construction Tax previously paid by the Project; and, any credits granted by RAP to the Project for improvements to dedicated park land or for eligible privately owned recreational facilities and amenities.

Per LAMC Section 12.33 E.3, any Park Fees collected by the City shall be expended within a certain radius from the project site, as specified below:

- a) Neighborhood Park: within a 2-mile radius
- b) Community Park: within a 5-mile radius
- c) Regional Park: within a 10-mile radius

## STAFF ANALYSIS AND RECOMMENDATION

In order for RAP staff to determine which mechanism, land dedication or payment of Park Fees, to recommend for the Board's review and approval, RAP staff analyzes each proposed development project, including its location, new population, surrounding parks, any nearby active or proposed park acquisition or park development project, existing park service radius gaps, etc. RAP staff also analyzes any parks, open spaces, or recreational areas anticipated to be provided by each proposed development project in order to determine if those facilities reduce the need for new public recreation and park facilities to serve the project residents.

PG. 6 NO.\_\_ 20-243

One of the most critical factors that RAP staff uses to analyze proposed developments is existing park service radius gaps. According to the Trust for Public Land 2020 Park Score Index, approximately 62% of residents in the City of Los Angeles live within a 10-minute walk, from a public park or open space. The Mayor's Office of Sustainability pLAn sets a goal of increasing the percentage of Angelenos living within a one-half mile from a park to at least 65% by 2025; 75% by 2035; and 100% by 2050. RAP has employed a variety of strategies, such as the 50 Parks Initiative, that are intended to increase park access and meet these park access goals.

## Site Analysis

The proposed Project is located within the Central City community of the City and within the Central City North Community Plan Area. Currently, the Project site is a warehouse and scrapyard with additional commercial space and existing live-work units. It is surrounded by industrial and commercial uses on all sides.

An aerial view of the Project site is attached hereto (Attachment 3). A map showing the generalized zoning of the project site is also attached (Attachment 4).

The proposed Project is located in a low-density area of the City. Below is analysis of the density of the area within walking distance of the Project site and a comparison to both citywide density and local community density:

- Half-mile walking distance of the Project site (EPADSS): 482 persons (1,303 persons per square mile)
- City of Los Angeles Population Density (2010 United States Census): 8,092 persons per square mile.
- South Los Angeles Community Plan Area (2017 American Community Survey): 8,010 persons per square mile

## Project Open Space and Recreational Areas

As previously discussed, the proposed Project also includes approximately 39,719 SF of common open space, which includes a publicly accessible paseo system, ground floor courtyard, indoor and outdoor amenity spaces, and a pool.

The amount of common open space being provided by the proposed Project does not appear to significantly exceed the amount of open space the proposed Project would otherwise be required to provide per LAMC Section 12.21 (or other planning documents, specific plans, etc.). Additionally, it does not appear that these open spaces will include the type and variety of active and passive recreational facilities and amenities that are typically found in the City's Neighborhood and Community Parks and that are needed to meet the needs of residents of all ages and abilities.

As currently proposed, these recreational amenities would likely not significantly reduce the Project's impact on existing public recreational and park facilities nor would they likely significantly reduce the need for new or expanded public recreational and park facilities to serve the Project's residents.

PG. 7 NO. 20-243

## Public Park Access

There are no RAP-owned public parks within a half-mile walking distance from the Project site. A map showing the project location and nearby public parks is attached hereto (Attachment 5).

As previously noted in this Report, a land dedication for a new public park could be located either on-site or off-site of the Project location. If a new public park was provided at the Project location the park would serve the new residents of the Project and would serve approximately 481 new, previously unserved, residents within a half-mile walking distance (Attachment 6). If a new public park was provided off-site of the Project location the park would serve the new residents of the Project as well as an unknown number of new, previously unserved, residents within a half-mile walking distance. If the proposed Project does elect to make some or all of its required land dedication off-site, staff would work with the Project to identify a site that would serve project residents, help close an existing park service area gap, and maximize, to the extent feasible, the number of new residents who would be within a half-mile walking distance of a public park.

## Nearby Public Park Projects

There are three (3) new public parks currently in development within a two (2) mile radius of the Project site.

- The 1<sup>st</sup> and Broadway Park Park Development (PRJ20781) (PRJ21252) Project, located at 217 West 1<sup>st</sup> Street, proposes the development of a new 1.96-acre community park in Council District 14. The 1st and Broadway Park Development (PRJ20781) (PRJ21252) Project is being led by the Bureau of Engineering (BOE) and is currently in the bid and award stage. It is unknown when the 1<sup>st</sup> and Broadway Park Development (PRJ20781) (PRJ21252) Project will be completed. The 1<sup>st</sup> and Broadway Park Development (PRJ20781) (PRJ21252) is not fully funded at this time.
- The Nevin Avenue Park (PRJ20833) Project, located at 1527 1531 East 32<sup>nd</sup> Street, proposes the development of a new 0.26-acre park in Council District 9. The Nevin Avenue Park (PRJ20833) Project is currently in the design stage. It is unknown when the Nevin Avenue Park (PRJ20833) Project will be completed. The Nevin Avenue Park (PRJ20833) Project is considered to be fully funded at this time.
- The 6<sup>th</sup> Street Park, Arts, River and Connectivity (PARC) Improvements Project, located under and adjacent to the new Sixth Street Viaduct, proposes the development of a new 12-acre park in Council District 14. The 6<sup>th</sup> Street PARC Improvements Project is being led by BOE and is currently in the design phase. The future 6<sup>th</sup> Street PARC will be located within a ½-mile of the Project site and is not fully funded at this time.

There are four (4) park renovation projects in development within a two (2) mile radius of the Project site that have previously been reviewed and approved by the Board and are currently fully funded:

- 6<sup>th</sup> & Gladys Park New Restroom (PRJ21130) Project
- Hollenbeck Park Light, Cameras, and HVAC (PRJ21383) Project
- Hollenbeck Park New Fitness Equipment (PRJ21320) Project
- Hollenbeck Park Park Renovation (PRJ20205) Project

PG. 8 NO.\_\_20-243

There are seven (7) park renovation projects currently in various stages of planning and development within a two (2) mile radius of the Project site that are either still pending Board approval and/or are not currently fully funded:

- San Julian Park New Restroom (PRJ21211) Project
- Pecan Recreation Center Ballfield Improvements (PRJ21341) Project
- Evergreen Recreation Center Outdoor Improvements (PRJ21429) Project
- Ramon D. Garcia Recreation Center Building Improvements (PRJ21157) Project
- Ross Snyder Recreation Center New Dog Park (PRJ21467) Project
- Boyle Heights Sports Center New Recreation Center (PRJ20061) Project
- Pershing Square Master Plan (PRJ21113) Project

## Staff Recommendation

RAP staff recommends that the appropriate mitigation measure for this proposed Project is the payment of in-lieu fees to the City as there are several projects within a two-mile radius that require additional funding in order to complete the proposed improvements.

Additionally, it should be noted that while the proposed Project is within a park service area gap, it is located in a relatively low-density area of the City. The density of the surrounding area within walking distance of the Project site is lower than the average density of the City and is lower than the average density of the Community Plan Area in which the proposed Project is located.

## FISCAL IMPACT

As it is not known at this time if the Advisory Agency will recommend the proposed Project dedicate park land to the City or to pay Park Fees, the potential Fiscal Impact to the RAP's General Fund is unknown.

## STRATEGIC PLAN INITIATIVES AND GOALS

Approval of this Board Report advances RAP's Strategic Plan by supporting:

**Goal No. 3:** Create & Maintain World Class Parks and Facilities **Outcome No. 3:** Increased park maintenance, with a focus on cleanliness.

Result: Collected fees will fund capital improvements at existing parks in the Project area.

NO. 20-243 PG. 9

This Report was prepared by Ligaya Khennavong, Management Assistant, Planning, Maintenance and Construction Branch.

## **LIST OF ATTACHMENTS**

- Conceptual Project Renderings
   Advisory Agency Filing Notice
- 3) Aerial View of Project Site
- 4) Generalized Zoning
- 5) Project Location and Surrounding Parks
- 6) EPADSS Report










# E7TH PODIUM HEIGHT ALIGNS WITH RETAINED PRESERVED BUILDINGS ON SITE



LOOKING UP FROM VIOLET STREET







#### **DEPARTMENT OF CITY PLANNING**

200 N. SPRING STREET, ROOM 525 LOS ANGELES, CA 90012-4801 AND 6262 VAN NUYS BLVD., SUITE 351

Van Nuys, CA 91401

## CITY PLANNING COMMISSION

RENEE DAKE WILSON PRESIDENT DANA M. PERLMAN VICE-PRESIDENT ROBERT L. AHN DAVID H. J. AMBROZ MARIA CABILDO CAROLINE CHOE RICHARD KATZ JOHN W. MACK MARTA SEGURA

JAMES K. WILLIAMS COMMISSION EXECUTIVE ASSISTANT II (213) 978-1300

# CITY OF LOS ANGELES

CALIFORNIA



**ERIC GARCETTI** MAYOR

#### **EXECUTIVE OFFICES**

MICHAEL J. LOGRANDE DIRECTOR (213) 978-1271

> ALAN BELL, AICP DEPUTY DIRECTOR (213) 978-1272

LISA M. WEBBER, AICP DEPUTY DIRECTOR (213) 978-1274

> JAN ZATORSKI DEPUTY DIRECTOR (213) 978-1273

FAX: (213) 978-1275

INFORMATION www.planning.lacity.org

## Filing Notification and Distribution

# REVISED TRACT MAP

ADDRESS: 2117-2147;2118-2142 Violet St.;7 <sup>th</sup>	DATE OF FILING AND MAP STAMP
Place	DATE: August 16, 2019
COMMUNITY: Central City North	VTT-MAP NO.: 74890
(X) COUNCIL DISTRICT NO: 14	ENV- 2017-438-EIR
Department of Public Works	DEEMED COMPLETE AND DISTRIBUTION
(X) Bureau of Engineering (5 copies)	DATE: February 13, 2017
(X) Bureau of Sanitation	
Department of Building and Safety	Hillside: ( ) Yes (X) No
<ul><li>(X) Grading Engineer (specify revision)</li></ul>	
(X) Zoning Engineer	( ) Community Redevelopment Agency
(X) Department of Transportation (3 copies)	(See Counter Map) (No. P.S.)
myladot@lacity.org	( ) Animal Regulation (Hillside)
Department of Water and Power	(X) Housing Department
( ) Underground Design	(X) Board of Education (No P.S.)
(X) Real Estate	(X) Los Angeles County Health Department
(X) Water System	(No P.S.)
(X) Fire Department	( ) City of Beverly Hills
lafdhydrants@lacity.org	(See Counter Map) (No P.S.)
( ) Community Plan Revision	( ) Dan O'Connell (if Mulholland Scenic Corridor)
(X) Department of Recreation and Parks	(X) Imaging Services
( ) Department of Telecommunications	(X) GIS - c/o Betty Dong
(X) Bureau of Street Lighting (No. P.S.)	( ) Neighborhood Council
( ) Community Redevelopment Agency	() Street Tree Services (Haul Route)
(See Counter Map) (No. P.S.)	bss.haulroute@lacity.org

The above revised tract has been filed with the Advisory Agency.

The Advisory Agency will await your report and recommendation regarding the above matter for 39 days. If we have not received a written report from you after 40 days from the date of filing, we will assume that you have no report to make. Please send us your comments by

Luciralia Ibarra

Deputy Advisory Agency

Susan Jimenéz

Administrative Clerk




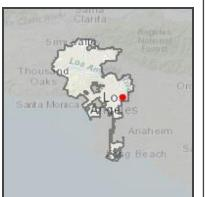


# **Aerial View of the Project Site**

Disclaimer: This map is for informational purposes only and relies on data from a variety of sources, which may or may not be accurate or current. The City of Los Angeles assumes no responsibility arising from the use of this map. The map and associated data are provided "as is" without warranty of any kind.







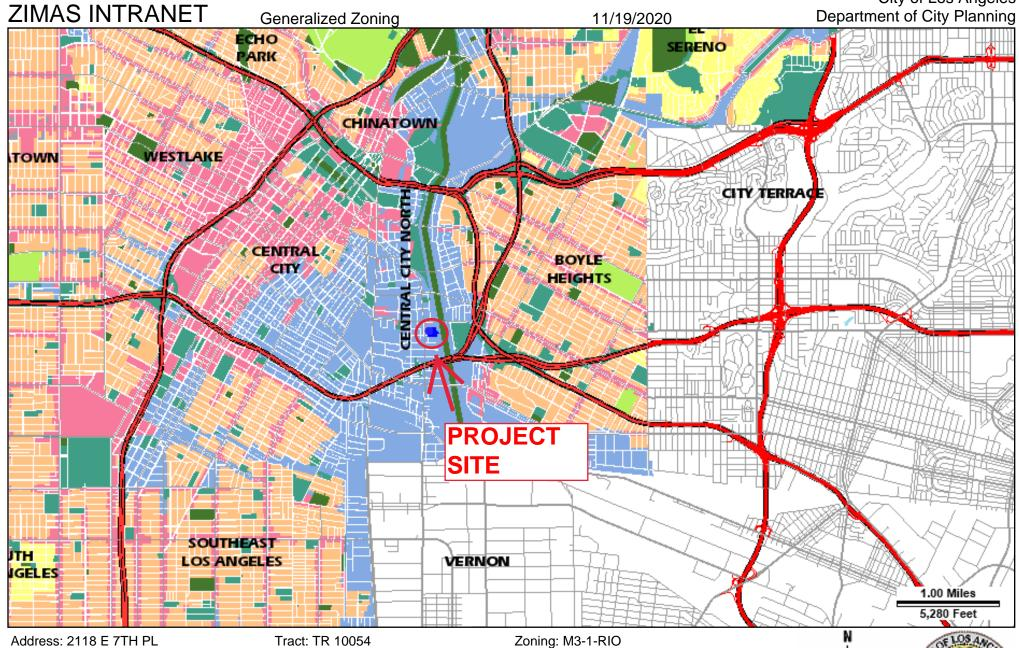
LEGEND

City Limits

NOTES

## **ATTACHMENT 4**

City of Los Angeles Department of City Planning



APN: 5166003012

PIN #: 124-5A217 344

Block: None Lot: 8 Arb: None

General Plan: Heavy Manufacturing



## **LEGEND**

## **GENERALIZED ZONING**

OS, GW

A, RA

RE, RS, R1, RU, RZ, RW1

R2, RD, RMP, RW2, R3, RAS, R4, R5, PVSP

CR, C1, C1.5, C2, C4, C5, CW, WC, ADP, LASED, CEC, USC, PPSP, MU, NMU

CM, MR, CCS, UV, UI, UC, M1, M2, LAX, M3, SL, HJ, HR, NI

P, PB

PF

## **GENERAL PLAN LAND USE**

## **LAND USE**

## RESIDENTIAL

Minimum Residential

Very Low / Very Low I Residential

Very Low II Residential

Low / Low I Residential

Low II Residential

Low Medium / Low Medium I Residential

Low Medium II Residential

Medium Residential

High Medium Residential

High Density Residential

Very High Medium Residential

#### **COMMERCIAL**

Limited Commercial

kimited Commercial - Mixed Medium Residential

Highway Oriented Commercial

Highway Oriented and Limited Commercial

Highway Oriented Commercial - Mixed Medium Residential

Neighborhood Office Commercial

Community Commercial

Community Commercial - Mixed High Residential

Regional Center Commercial

## **FRAMEWORK**

## **COMMERCIAL**

Neighborhood Commercial

General Commercial

Community Commercial

Regional Mixed Commercial

## **INDUSTRIAL**

Commercial Manufacturing

Limited Manufacturing

Light Manufacturing

Heavy Manufacturing

Hybrid Industrial

## **PARKING**

Parking Buffer

## **PORT OF LOS ANGELES**

General / Bulk Cargo - Non Hazardous (Industrial / Commercial)

General / Bulk Cargo - Hazard

Commercial Fishing

Recreation and Commercial

Intermodal Container Transfer Facility Site

## LOS ANGELES INTERNATIONAL AIRPORT

Airport Landside / Airport Landside Support

Airport Airside

LAX Airport Northside

#### **OPEN SPACE / PUBLIC FACILITIES**

Open Space

Public / Open Space

Public / Quasi-Public Open Space

Other Public Open Space

Public Facilities

## **INDUSTRIAL**

Limited Industrial

Light Industrial

## **CIRCULATION**

# STREET

STREET			
0000000000	Arterial Mountain Road	•••••••	Major Scenic Highway
	Collector Scenic Street		Major Scenic Highway (Modified)
	Collector Street	•••••••	Major Scenic Highway II
	Collector Street (Hillside)		Mountain Collector Street
*************	Collector Street (Modified)		Park Road
	Collector Street (Proposed)		Parkway
	Country Road		Principal Major Highway
	Divided Major Highway II		Private Street
	Divided Secondary Scenic Highway	•••••••	Scenic Divided Major Highway II
000000000	Local Scenic Road		Scenic Park
	Local Street	••••••••	Scenic Parkway
, <del>*********</del> /	Major Highway (Modified)		Secondary Highway
	Major Highway I		Secondary Highway (Modified)
	Major Highway II	••••••	Secondary Scenic Highway
/ <del>******</del> /	Major Highway II (Modified)		Special Collector Street
FREEWA	vc		Super Major Highway
	Freeway		
	Interchange On-Ramp / Off- Ramp		
	Railroad		
	Scenic Freeway Highway		
000000000	Scenic Freeway Filgriway		
MISC. LII	NES		
	Airport Boundary		MSA Desirable Open Space
	Bus Line		Major Scenic Controls
	Coastal Zone Boundary		Multi-Purpose Trail
	Coastline Boundary		Natural Resource Reserve
	Collector Scenic Street (Proposed)		Park Road
	Commercial Areas		Park Road (Proposed)
	Commercial Center		Quasi-Public
	Community Redevelopment Project Area		Rapid Transit Line
	Country Road		Residential Planned Development
× × × ×	DWP Power Lines		Scenic Highway (Obsolete)
***	Desirable Open Space	oo	Secondary Scenic Controls
• - • -	Detached Single Family House	- • - •	Secondary Scenic Highway (Proposed)
	Endangered Ridgeline		Site Boundary
	Equestrian and/or Hiking Trail	$\otimes$ —	Southern California Edison Power
	Hiking Trail		Special Study Area
• - • - • - •	Historical Preservation	• • • • •	Specific Plan Area
	Horsekeeping Area	- • - •	Stagecoach Line
	Local Street		Wildlife Corridor

**POINTS OF INTEREST** f Alternative Youth Hostel (Proposed) Animal Shelter 🕍 Area Library 🕍 Area Library (Proposed) The Bridge ▲ Campground ▲ Campground (Proposed) Cemetery **HW** Church ▲ City Hall (XX) Community Center (MI) Community Library (Proposed Expansion) I/I Community Library (Proposed) XX Community Park (XX) Community Park (Proposed Expansion) XX Community Park (Proposed) Community Transit Center ♣ Convalescent Hospital Correctional Facility Cultural / Historic Site (Proposed) \* Cultural / Historical Site Cultural Arts Center DMV DMV Office DWP DWP T DWP Pumping Station Equestrian Center Fire Department Headquarters Fire Station Fire Station (Proposed Expansion) Fire Station (Proposed) Fire Supply & Maintenance ★ Fire Training Site 🏯 Fireboat Station ➡ Health Center / Medical Facility Helistop Historic Monument

m Historical / Cultural Monument

>> Horsekeeping Area (Proposed)

>> Horsekeeping Area

<b>%</b>	Horticultural Center
•	Hospital
+	Hospital (Proposed)
HW	House of Worship
е	Important Ecological Area
e	Important Ecological Area (Proposed)
$\Theta$	Interpretive Center (Proposed)
ĴĈ	Junior College
<b>(1)</b>	MTA / Metrolink Station
<b>(1)</b>	MTA Station
	MTA Stop
MWD	MWD Headquarters
<b>9</b>	Maintenance Yard
$\underline{\bot}$	Municipal Office Building
P	Municipal Parking lot
X	Neighborhood Park
<b>X</b>	Neighborhood Park (Proposed Expansion
X	Neighborhood Park (Proposed)
1	Oil Collection Center
₽	Parking Enforcement
HQ	Police Headquarters
•	Police Station
	Police Station (Proposed Expansion)
•	Police Station (Proposed)
•	Police Training site
PO	Post Office
*	Power Distribution Station
*	Power Distribution Station (Proposed)
<b>\$</b>	Power Receiving Station
<b>\$</b>	Power Receiving Station (Proposed)
С	Private College
Ε	Private Elementary School
1	Private Golf Course
<u>/</u>	Private Golf Course (Proposed)
JH	Private Junior High School
PS	Private Pre-School
XXX	Private Recreation & Cultural Facility
SH	Private Senior High School
SF	Private Special School
Ê	Public Elementary (Proposed Expansion)

	É	Public Elementary School
	Ê	Public Elementary School (Proposed)
	*	Public Golf Course
	1	Public Golf Course (Proposed)
		Public Housing
		Public Housing (Proposed Expansion)
	ĴΉ	Public Junior High School
	ĴΉ	Public Junior High School (Proposed)
	MS	Public Middle School
	SH	Public Senior High School
	ŝĤ	Public Senior High School (Proposed)
	*	Pumping Station
	$\overline{*}$	Pumping Station (Proposed)
	* Aces	Refuse Collection Center
	ivii	Regional Library
		Regional Library (Proposed Expansion)
1)		Regional Library (Proposed)
	菸	Regional Park
	菰	Regional Park (Proposed)
	RPD	Residential Plan Development
		Scenic View Site
		Scenic View Site (Proposed)
	ADM	School District Headquarters
	SC	School Unspecified Loc/Type (Proposed)
	*	Skill Center
	SS	Social Services
	*	Special Feature
	Ŵ	Special Recreation (a)
	SF	Special School Facility
	SF	Special School Facility (Proposed)
	111111	Steam Plant
	\$m	Surface Mining
	$\Rightarrow$	Trail & Assembly Area
	*	Trail & Assembly Area (Proposed)
	UTL	Utility Yard
	•	Water Tank Reservoir
	Ł	Wildlife Migration Corridor
	$\sim$	Wildlife Preserve Gate

#### SCHOOLS/PARKS WITH 500 FT. BUFFER Planned School/Park Site Existing School/Park Site Inside 500 Ft. Buffer Other Facilities **Opportunity School Aquatic Facilities Charter School** Park / Recreation Centers Beaches **Elementary School Child Care Centers** Performing / Visual Arts Centers Span School Dog Parks **Recreation Centers** Special Education School **Golf Course**

Senior Citizen Centers

## **COASTAL ZONE**

**Historic Sites** 

**Skate Parks** 

Horticulture/Gardens

Coastal Zone Commission Authority

Calvo Exclusion Area

Not in Coastal Zone

Dual Jurisdictional Coastal Zone

## TRANSIT ORIENTED COMMUNITIES (TOC)

Tier 1 Tier 3
Tier 2 Tier 4

Note: TOC Tier designation and map layers are for reference purposes only. Eligible projects shall demonstrate compliance with Tier eligibility standards prior to the issuance of any permits or approvals. As transit service changes, eligible TOC Incentive Areas will be updated.

High School

Middle School

**Early Education Center** 

## WAIVER OF DEDICATION OR IMPROVEMENT

Public Work Approval (PWA)

Waiver of Dedication or Improvement (WDI)

## **OTHER SYMBOLS**

Lot Line Airport Hazard Zone Tract Line Census Tract Coastal Zone -- Lot Cut **Council District** ---- Easement **LADBS District Office** Zone Boundary Downtown Parking Building Line Fault Zone Lot Split Fire District No. 1 Community Driveway Tract Map Building Outlines 2014 Parcel Map ---- Building Outlines 2008

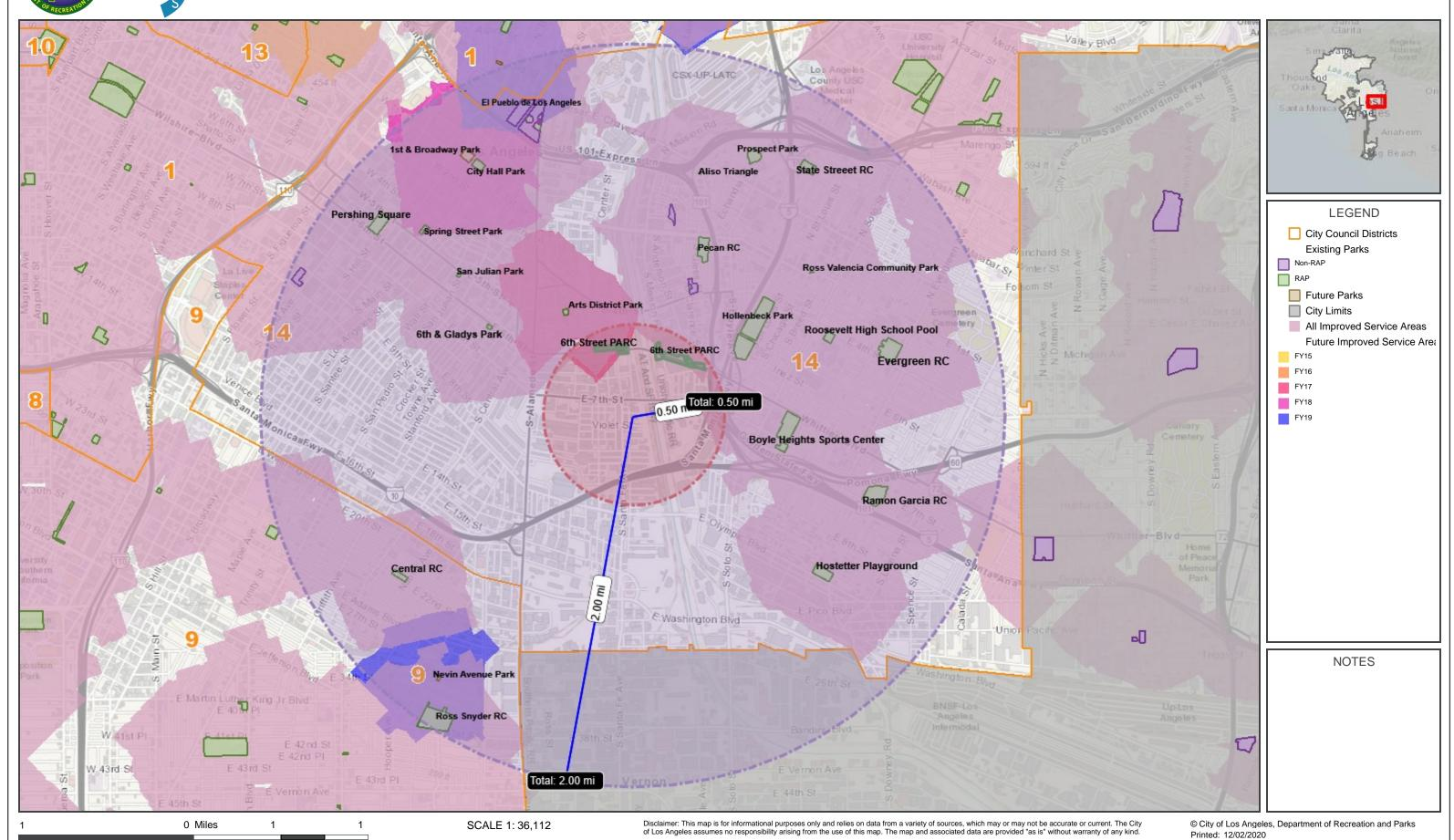
Flood Zone
Hazardous Waste
High Wind Zone
Hillside Grading
Historic Preservation Overlay Zone
Specific Plan Area
Very High Fire Hazard Severity Zone
Wells





# **Project Site and Surrounding Parks**

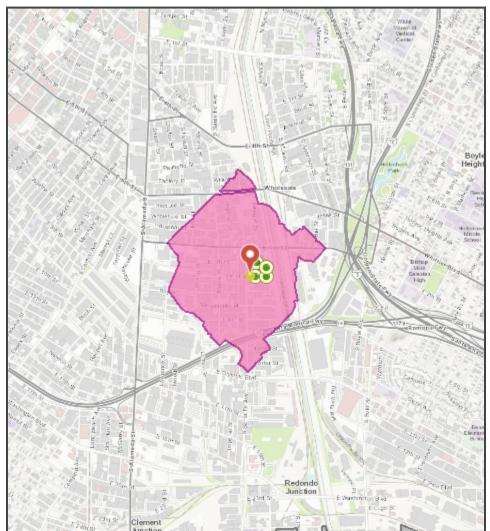








## **Park Analysis Report**



## **Scenario Information**

Scenario Name:

VTT-74890

## Description:

Construction of two buildings with 347 live-work units, along with office, restaurant, and commercial spaces.

Scenario Type:

New Park

Park Class:

Improved

Baseline Dataset\*:

All Parks (RAP and Non-RAP)

\*The baseline dataset is the existing parks dataset whose service areas are used to calculate the currently non-served metrics given below in blue. These residents and households, which would be served by the proposed park, are not currently served by any existing park in the baseline dataset.

## **Population and Age Breakdown**

## **Household and Income Breakdown**

<b>Total Residents</b>	Currently Non-Served	Total Households	Currently Non-Served
Served:	Residents Served:	Served:	Households Served:

Residents Served: 482 481 Households Served: 304 304

Resident	s Served by Age		Households Serv	ved by Annual I	ncome
Under Age 5:	11	11	Under \$25,000:	164	164
Age 5 to 9:	9	9	\$25,000 to \$34,999:	14	14
Age 10 to 14:	6	6	\$35,000 to \$49,999:	27	27
Age 15 to 17:	6	6	\$50,000 to \$74,999:	18	18
Age 18 to 64:	429	429	\$75,000 and Over:	81	81
Age 65 and Over:	21	20		Sou	ce: Census/ACS 2010